

vLoc3 Series Utility Locators



Locate with speed, accuracy and confidence with the vLoc3 series of buried utility locators



vLoc3-Pro Utility Locator

The **vLoc3-Pro utility locator** introduces new innovative tools for locating buried utilities assuring damage prevention while gathering information for analysis. Distortion is easily detected by the receiver's two sets of 3D antennas and displayed on the bright full-color display. Along with classic locate screens the vLoc3 series locators offer new locate perspective screens:

Vector Locate - for fully-automatic non-walkover locating

Transverse Graph - showing both peak and null simultaneously providing immediate measurement of signal distortion **Plan View** - showing the relative orientation of the cable at any angle

Sonde Locate - with guidance arrows leading to the sonde location even when it is vertical

The highly user-configurable vLoc3 series contains eight passive locate modes, fault-find mode, SD (showing direction of outgoing current), and a range of configurable frequencies from 98Hz to 200kHz. Audio and mechanical vibration alerts can also be configured by the user providing warnings for shallow depth, overload, overhead cables, and excessive swinging. Plug-in-play options for the receiver include optional Bluetooth module usable with external GPS devices and MLA foot to locate buried markers.

Real time distortion alerts in the vLoc3-Pro and vLoc3-ML





A green bar graph indicates clean locating conditions with very low distortion





A red bar graph indicates very high distortion. Both Peak and Null locates are subject to significant positional errors

Transverse Plot Screen

is used to display the

peak and null to compare

distortion shape

Plan View Screen - displays

the theoretical line in 2D

from above ground in

omnidirectional mode

🔞 🖇 🗢 🔳 🔳

🔞 🛿 🖗 📣 🔳

8.19kHz

3'9"

14'5"

12.9m/

33dB 14.1mA

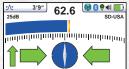
Utility locate modes for vLoc3-Pro and vLoc3-ML

512Hz

Vector Locate - shows

orientation, line position,

🔞 🛿 🖗 📣 🔳



Classic Screen - as in previous vLoc locators, with the addition of three color-coded distortion levels



43.3mA

4'2"

Sonde Screen - arrow guidance showing direction to the sonde and depth of cover









Loc3-10Tx 10-Watt Transmitter



vLoc3-ML Marker and Utility Locator

The **vLoc3-ML** with built-in transceiver is designed for contractors and utility companies to accurately detect and pinpoint major brands of buried passive electronic markers. The vLoc3-ML locator combines Vivax-Metrotech's advanced line locating technology and electronic marker system (EMS) detection in a single instrument capable of detecting and measuring the depth of commercially available EMS markers.



Along with classic locate screens the vLoc3 series locators offer new locate perspective screens:

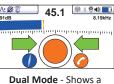
Vector Locate - for fully automatic non-walkover locating

Transverse Graph - showing both peak and null simultaneously providing immediate measurement of signal distortion

Plan View - showing the relative orientation of the cable at any angle **Sonde Locate** - with guidance arrows leading to the sonde location even when it is vertical

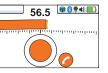
The highly user-configurable vLoc3-ML includes EMS marker locate mode, eight passive locate modes, fault-find mode, SD (showing direction of outgoing current), and a range of configurable frequencies from 98Hz to 200kHz. Audio and mechanical vibration alerts can also be configured by the user providing warnings for shallow depth, overload, overhead cables, and excessive swinging. Plug-in-play options for the receiver include an optional Bluetooth module usable with external GPS devices.

Marker locate modes

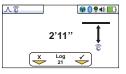


peak locate response for both utility and marker location simultaneously

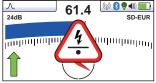
Real-time warnings in the vLoc3-Pro and vLoc3-ML



Dedicated Marker Mode - Shows a peak locate response for the buried marker



Marker Depth Readings - along with logging options are shown in the Dedicated Marker Mode



Real-time warnings are displayed across the receiver's display and accompanied by a mechanical vibration alert. Warnings are logged along with the cover of depth information when using the data logging feature of the receiver. All warnings can be turned or or off through the receiver's setup menu.



Signal Overload - Usually caused by operating very close to a power transformer or placing the unit very close to a transmitter in the Induction mode.



Swing Alert - This indicates that the operator is swinging the locator excessively and could result in misleading information.



Shallow Cable - Indicates that the locator has detected a cable that is possibly less than 5.0"/15cm deep.



Overhead cable - This indicates that the signal is mainly radiating from above traveling along overhead cables.

Self-test feature in the vLoc3 series receivers

-	Self Test: F	ASSE	D			
	110.3	1	1	1	1	
•	110.3	1	1	1	1	
	64.1	1	1	1	1	
	110.3	1	1	1	<	
	110.3	1	1	1	<	
	64.1	1	1	1	1	

Our patented on-the-fly integrated self-test feature provides the operator with total confidence that the equipment is in full working order. The test can be initiated in the field and require no extra equipment and no need to connect to a computer. Direct signal injection is used to confirm the antenna transfer function while further self-test check everything from the circuit boards to the LCD. Measurements are compared to the initial factory calibration and then subsequent self-tests performed to check the system has remained within the specified accuracy. The self-test automatically

checks all six sensors using three frequencies of low, medium, and high. The self-test results are stored in the internal memory with date and time stamps for later extraction using the free MyLocator3 desktop app available from our website.

vLoc3-9800 Utility Locator

The **vLoc3-9800** is the updated version of the popular legacy 9860XT and 9890XT locators. Now with updated modern technology we have combined the best of both legacy locators into the vLoc3-9800.

The vLoc3-9800 utility locator introduces new innovative tools for locating buried utilities assuring damage prevention while gathering information for analysis. The highly user-configurable vLoc3-9800 contains two passive locate modes, and a range of configurable frequencies from 98Hz to 200kHz. Depth of cover and current on the line are shown with the push of a button. Pinpoint cable faults using directional arrows with the optional plug-in A-Frame.

The vLoc3-9800's 16-bit color, high visibility LCD, 4.3"/10cm display provides ultra-fast response with left/right arrow indicators while in auto-gain mode or peak locate bar graph with numeric value in manual gain mode. The vLoc3-9800 provides versatility with low frequencies for the telecom, power, and CATV industries as well as higher frequencies for the gas, water and sewer industries.

Options for the vLoc3-9800 include Bluetooth and plug-in Marker Locator Adapter.

vLoc3-MLA Marker Locator Adapter

The **vLoc3-MLA (Marker Locator Adapter)** is designed for easy, fast and accurate location of buried EMS markers. Once located the MLA will give depth of cover to the buried marker with the touch of a button. The MLA attaches to the bottom of vLoc3-Pro, vLoc3-9800 and vLoc3-5000 receivers.

When attached and pluged in to the receivers two marker related operating modes are enabled. In the dedicated marker mode, the receiver screens show a peak bar graph with the signal strength from the marker, the marker type and depth to the marker. In the dual marker mode all the above are shown in addition to the standard utility locate screen including left/right arrows and compass.

The plug-and-play MLA will detect any one of nine marker types, in good conditions, buried to a depth of 6'/2m and large flat markers to 9'/3m.

Loc3 Series Broadband Transmitters

The Loc3-series broadband transmitters have selectable induction frequencies from 8kHz to 200kHz and direct-connect frequencies from 98Hz to 200kHz^{*}, SD mode (signal direction), fault-find mode, and true resistance measurement up to 1 Mohm are all standard. The two-inch by one-inch backlit dot matrix display shows output current, connection type, volts, resistance, frequency, volume, battery condition and high voltage warnings.

Packaged in a lightweight, rugged, ergonomic IP54 housing, the transmitter provides consistent current output in direct connect, clamp and induction modes. The transmitter has protection against inadvertent connection to incoming voltages up to 260V.

The Loc3 series broadband transmitters are available in 5-watt, 10-watt, and 25-watt versions. These transmitters operate on "D" cell alkaline batteries or our custom rechargeable Li-ion battery tray.

- Built-in AVO meter
- SD & SiS modes for positive identification in congested areas
- Lightweight at only 7.15 lbs. / 3.24 kg with Li-ion battery *
- Transmit up to three frequencies simultaneously.
- Fault-find mode for locating sheath-to-ground fault
- * Depending on the transmitter model





The MLA works with the vLoc3-Pro, vLoc3-9800 and vLoc3-5000 receivers







VMMap Utility Mapping and Cloud Storage

When used with the vLoc series receivers, the VMMap Utility Mapping app records data from the field which is instantly available online or can be shared by using the email function in the app to send .kml or .csv files. Field technicians using a vLoc series receiver can capture and store to the cloud depth readings, GPS coordinates, distance between locates and more.

The image capture feature in the app allows the user to attach a JPEG format image to the surveys. This is useful to add points of interest or a snapshot of the completed survey. Users can access the log files with the data captured in the app via the web portal or share it from within the app. The data is compatible with Google Maps, Asset Management and GIS software. The VMMap app generates maps in real time giving confidence to the field technician that the data being collected is accurate. Location data is obtained from the mobile phone, the locators GPS or an external GPS device of your choice.

- Uses both Google and Apple Maps
- Low and high GPS accuracy settings
- Plug-and-play Bluetooth pairing to receivers
- Export to a .kml file for use with popular GIS programs
- Compatible with Google Maps, Asset Management and GIS software
- Show multiple utilities on one map with color coded utility drop pins

The VMMap application is compatible with both iOS and Android devices.





MyLocator3 Fleet Management Tool

Manage a single or fleet of vLoc3 series utility locators with the free MyLocator3 app. Configure locators by turning on or off features, selecting which frequencies the user has access to and creating custom startup screens with logo or owners information.



When a locator is connected to a computer running the MyLocator3 software, the program will automatically search our database for the latest software for both the utility locator and desktop application. The utility locator connects to the computer running MyLocator3 by the supplied USB cable.

Data transfer – MyLocator3 app will download the data collected from the locator including timestamps, GPS coordinates, depth measurements, current on the line, and notes entered at the time of locate.

Software updates – MyLocator3 checks for locator software updates and app software updates whenever connected to the Internet.

Personalize – Add owner/user information, a background picture or logo, or a short message to the startup screen.

Lock Feature – The locator's configurations and settings can be locked, enabling equipment or safety officers to ensure that features selected or removed by management cannot be over ridden by the user (requires optional lockout dongle).

			Version 1.1 Serial: 21	901142068 3 Apr 2019 21:35	05 (O)	MyLocator3 Appli Version 1,4 Released 7 March 2015 Lancuage	Inglish
Locator -						- 0	x
D E	B	E i					
	1	Menuits	erń.	On Neru .	Setting		10
B	>	Backlight	. 11	1	Auto	~	
	2	Imp/Metric		2	Feet	*	
2	>	Continuous Info Warnings Sourids Natio Power Sound Addio Sound		1	Med - Depth & Current -		
7	2			10			
202	>			N		~	
	10.1			2			
					Real		
	100				Real		
	-	Active Sound		12	FAd	100	
	-	Locate Perspective		×.		1	
	1.0	Classic Locate		12			
	1000			12	10 mins -		
	1.4				Bluetooth		
		> Language Menu Frequency Menu		1	English	~	
				120			
	1000	Marker Type Satellite Info				-	
		Satellite Info Bluetooth Paining		0			
		bineobotu kajiring		- R		-	40.

NBEG i

Vivax-Metrotech Ltd.

Unit 1, B/C Polden Business Centre, Bristol Road, Bridgwater, Somerset, TA6 4AW, UK Tel: +44(0)1793 822679 Email: SalesUK@vxmt.com

Vivax Canada Inc.

41 Courtland Ave Unit 8, Vaughan, ON L4K 3T3, Canada Tel: +1-289-846-3010 Fax: +1-905-752-0214 Email: SalesCA@vxmt.com

Metrotech Vertriebs GmbH

Am steinernen Kreuz 10a, – 96110 Schesslitz, Germany Tel: +49 9542 77227-43 Email: SalesEU@vxmt.com

CA 9505

Vivax-Metrotech (Shanghai) Ltd.

3/F No.90, Lane 1122 Qinzhou Rd.(N), Shanghai, China 200233 Tel: +86-21-5109-9980 Fax: +86-21-2281-9562 Email: SalesCN@vxmt.com.cn

Vivax-Metrotech SAS

Technoparc - 1 allée du Moulin Berger, 69130 Ecully, France Tel: +33 (0)472 53 03 03 Fax: +33 (0)472 53 03 13 Email: SalesFR@vxmt.com

Vivax-Metrotech Corp. (Headquarters)

3251 Olcott Street, Santa Clara, CA 95054, USA T/Free: 1-800-446-3392 Phone: +1-408-734-1400 Fax: +1-408-734-1415 Email: SalesUSA@vxmt.com

Ventas para América Latina

3251 Olcott Street, Santa Clara, CA 95054, USA T/Free: 1-800-446-3392 Tel: +1-408-734-1400 Fax: +1-408-743-5597 Email: LatinSales@vxmt.com

Local Vivax-Metrotech Distributor:

Tag us on social media @vivax_metrotech



VIVAX METROTECH V1.3 (Jun 2023)

Disclaimer: Product and accessory specifications and availability is subject to change without prior notice.